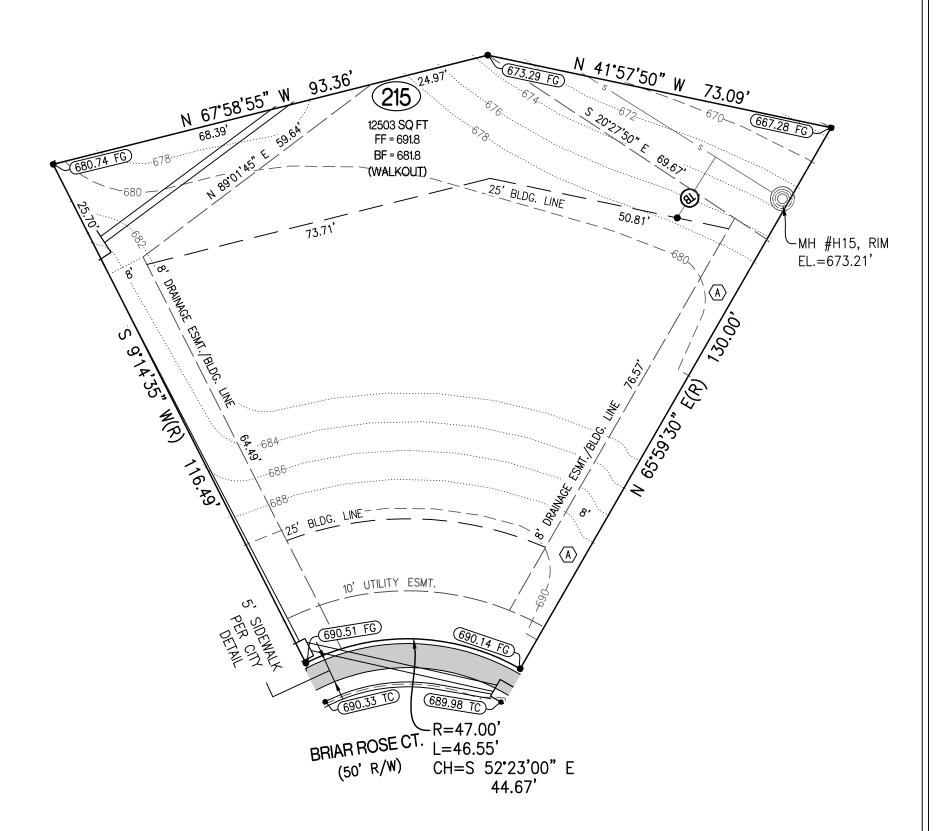
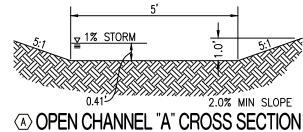

PLOT PLAN LOT 215





CERTIFICATION:

I HEREBY CERTIFY THAT THE ABOVE LOT WAS SURVEYED UNDER MY DIRECTION. I FURTHER STATE THAT THE ABOVE LOT DOES NOT LIE WITHIN THE 100 YEAR FLOOD PLAIN AS ADOPTED BY THE CITY OF COLUMBIA, MISSOURI.



DAVID T. BUTCHER, PLS-2002014095 5/8/2021

LEGEND:

- o 1/2" IRON PIPE
- PERMANENT MONUMENT
- (R) RADIAL LINE
- PROPOSED SANITARY SEWER PROPOSED LOCATION OF
- SEWER LATERAL PROPOSED SAN. SEWER MANHOLE BASED ON DESIGN PLAN
- (XXX.XX TC) PROPOSED TOP OF CURB EL. BASED ON DESIGN PLAN
- FF = XXX.X MINIMUM FINISHED FLOOR
 - **®** TRACER BOX

DESCRIPTION:

LOT 215 OF BRECKENRIDGE PARK, PLAT No. 2, RECORDED IN PLAT BOOK 55, PAGE 32, LOCATED IN COLUMBIA, BOONE COUNTY, MISSOURI.

DATE ENGINEERING CONSULTANTS 1000 W. Nifong Blvd., Building 1 Columbia, Missouri 65203

(573) 447-0292

www.crockettengineering.co	m

 CORPORATE NUMBER: 2000151304		BRECKENRIDGE PARK, PLAT No. 2
	SCALE:	PLOT PLAN LOT 215
5/8/2021	1" = 20'	SEC 17 - T 48N - R 13W
	DRAWN BY:	COLUMBIA, BOONE COUNTY, MISSOURI
140213	KWF	ADDRESS:

