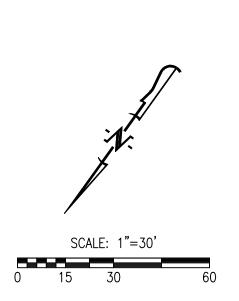
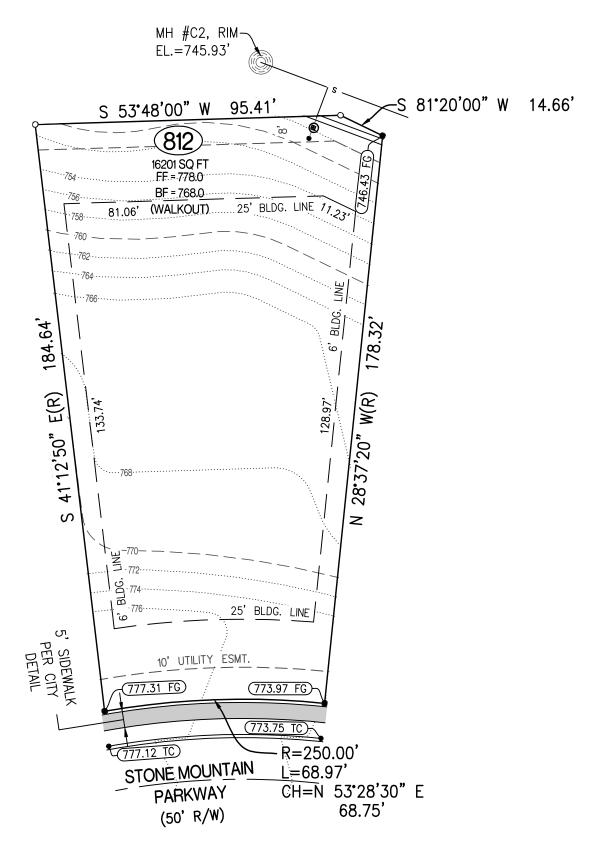

PLOT PLAN LOT 812





CERTIFICATION:

I HEREBY CERTIFY THAT THE ABOVE LOT WAS SURVEYED UNDER MY DIRECTION. I FURTHER STATE THAT THE ABOVE LOT DOES NOT LIE WITHIN THE 100 YEAR FLOOD PLAIN AS ADOPTED BY THE CITY OF COLUMBIA, MISSOURI.



DAVID T. BUTCHER, PLS-2002014095 11/16/2020

DATE

LEGEND:

- o 1/2" IRON PIPE
- PERMANENT MONUMENT
- (R) RADIAL LINE
- PROPOSED SANITARY SEWER
 PROPOSED LOCATION OF
 SEWER LATERAL
 - PROPOSED SAN. SEWER MANHOLE
 BASED ON DESIGN PLAN
- (XXX.XX TC) PROPOSED TOP OF CURB EL. BASED ON DESIGN PLAN

FF = XXX.X MINIMUM FINISHED FLOOR

B TRACER BOX

DESCRIPTION:

LOT 812 OF THE VINEYARDS, PLAT No. 8, RECORDED IN PLAT BOOK 54, PAGE 55, LOCATED IN COLUMBIA, BOONE COUNTY, MISSOURI.



1000 W. Nifong Blvd., Building 1 Columbia, Missouri 65203 (573) 447-0292

www.crockettengineering.com

,	CORPORATE NUMBER: 2000151304		THE VINEYARDS, PLAT No. 8
	DATE:	SCALE:	PLOT PLAN
	2/20/2020	1" = 30'	LOT 812 NW QUARTER SEC 22- T 48 N - R 12 W
	PROJECT:	DRAWN BY:	
	041371	NMD	COLUMBIA, BOONE COUNTY, MISSOURI
	041371	NIVID	ADDRESS: