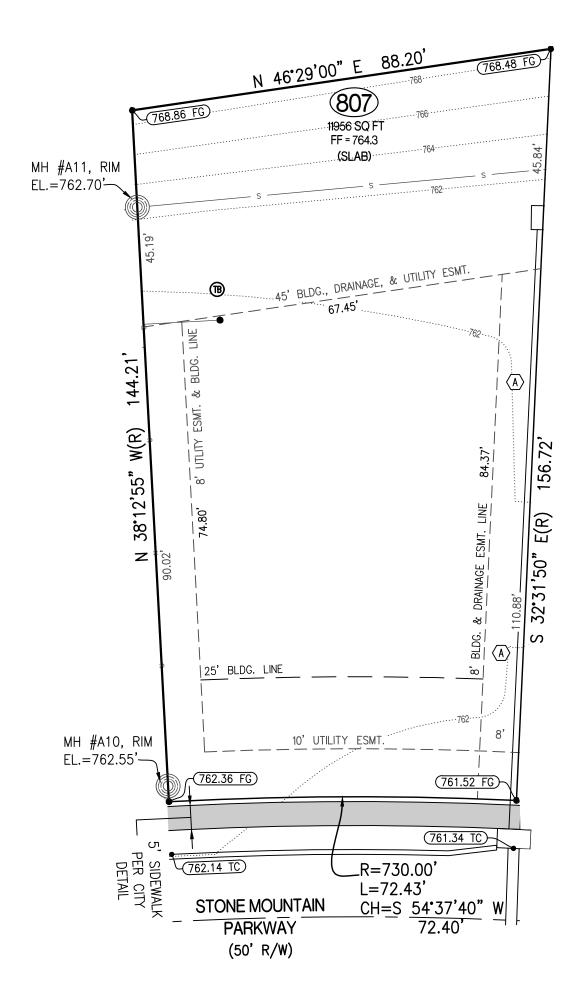
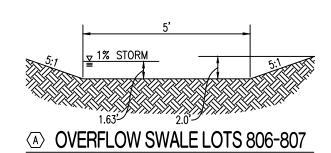

PLOT PLAN LOT 807





CERTIFICATION:

I HEREBY CERTIFY THAT THE ABOVE LOT WAS SURVEYED UNDER MY DIRECTION. I FURTHER STATE THAT THE ABOVE LOT DOES NOT LIE WITHIN THE 100 YEAR FLOOD PLAIN AS ADOPTED BY THE CITY OF COLUMBIA, MISSOURI.



DAVID T. BUTCHER, PLS-2002014095 11/16/2020

DATE

LEGEND:

- o 1/2" IRON PIPE
- PERMANENT MONUMENT
- (R) RADIAL LINE
- PROPOSED SANITARY SEWER
 PROPOSED LOCATION OF
 SEWER LATERAL
- PROPOSED SAN. SEWER MANHOLE
 BASED ON DESIGN PLAN

 (XXX.XX TC) PROPOSED TOP OF CURB EL.

BASED ON DESIGN PLAN FF = XXX.X MINIMUM FINISHED FLOOR

® TRACER BOX

DESCRIPTION:

LOT 807 OF THE VINEYARDS, PLAT No. 8, RECORDED IN PLAT BOOK 54, PAGE 55, LOCATED IN COLUMBIA, BOONE COUNTY, MISSOURI.



1000 W. Nifong Blvd., Building 1 Columbia, Missouri 65203 (573) 447-0292

(573) 447-0292
www.crockettengineering.com

CORPORATE NUMBER: 2000151304		THE VINEYARDS, PLAT No. 8	
DATE:	SCALE:	PLOT PLAN	
2/20/2020	1" = 20'	LOT 807	
PROJECT:	DRAWN BY:	NW QUARTER SEC 22- T 48 N - R 12 W	
		COLUMBIA, BOONE COUNTY, MISSOURI	
041371	NMD	ADDRESS:	

